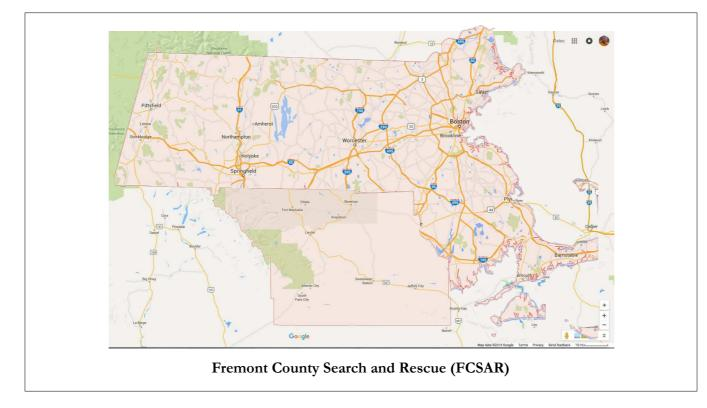
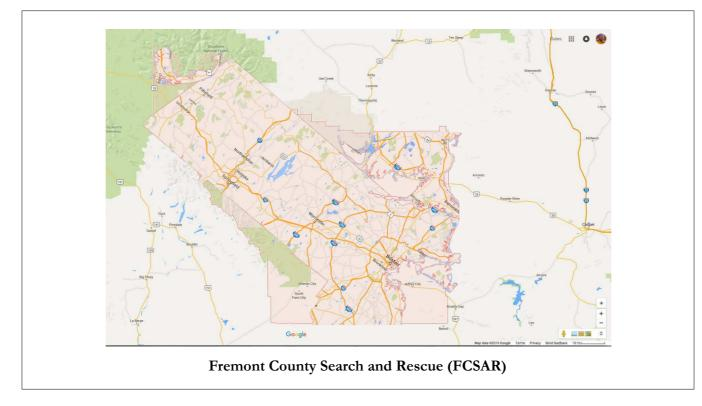
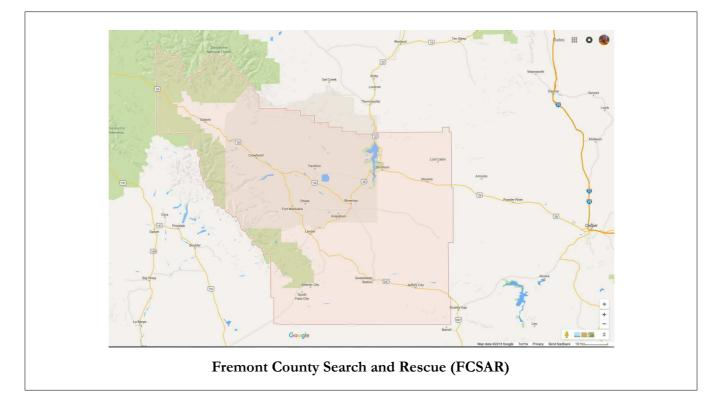
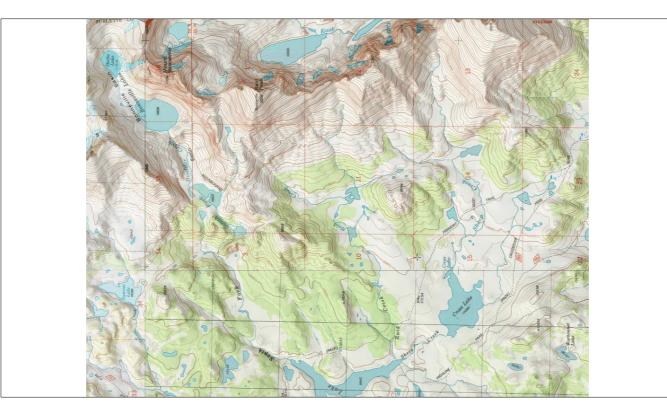


Fremont County WY - roughly the size of MA 5 ambos 3 SAR teams









Background of story

1st click: yesterday's route from above Bonneville Basin to campsite

evening planning session for moving without instructors on next day

2nd click: students' route, approx 5 mi total

3rd click: Instructor route, approx 2.5 mi

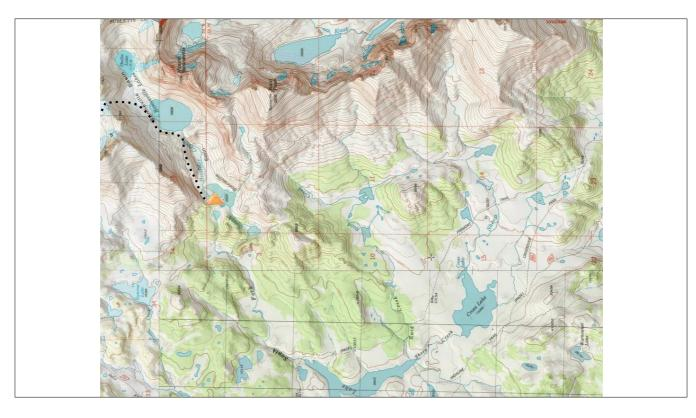
Story updates concluding with Investigation session

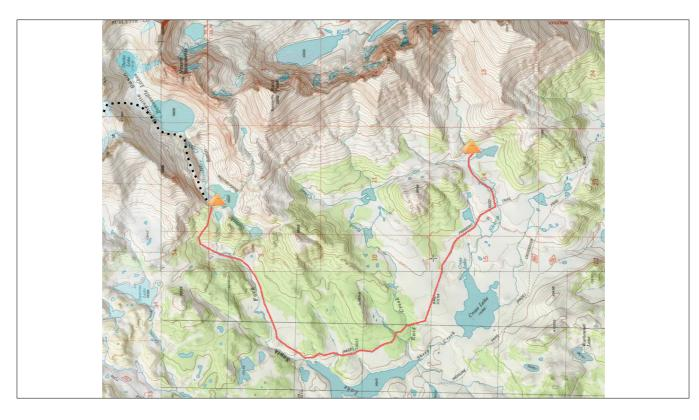
run through Q&A

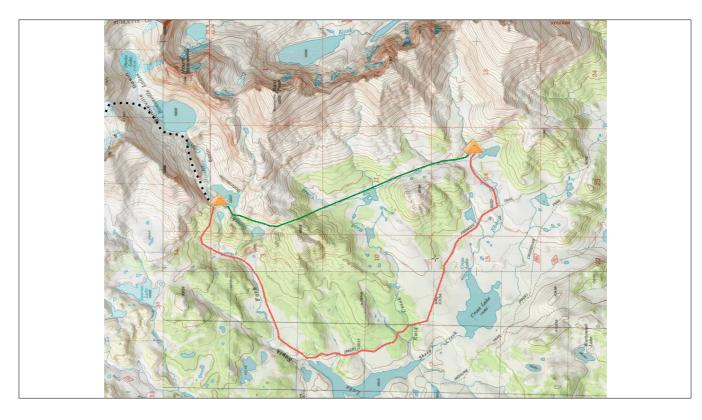
move into planning session #1: it's now 4:00, what's game plan until midnight?


get plans

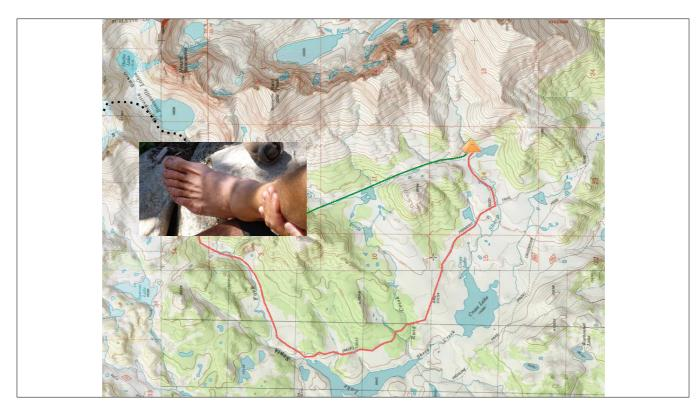
Update story! Johnny's pack found (4th click) near camp, Johnny found on ridge near groover zone (5th click) Plan session #2




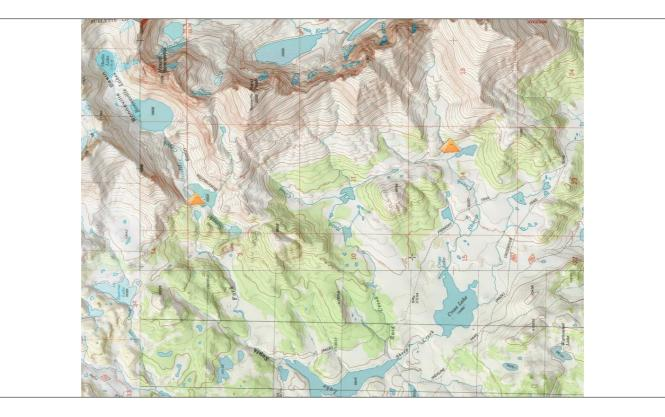












SEARCH

-Investigation: PLS/LKP

-SWEET

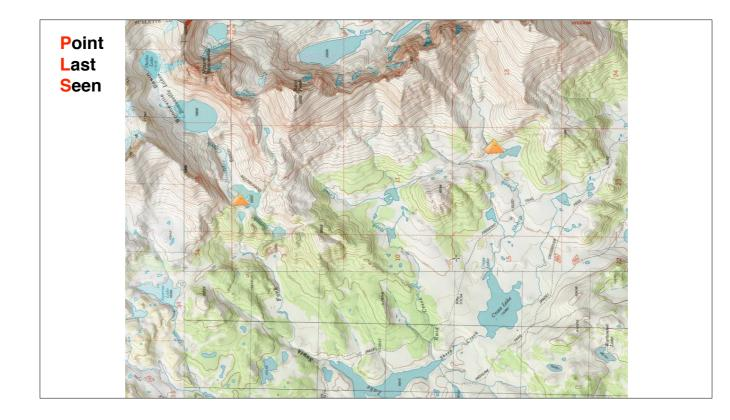
-Hasty Search/Communication

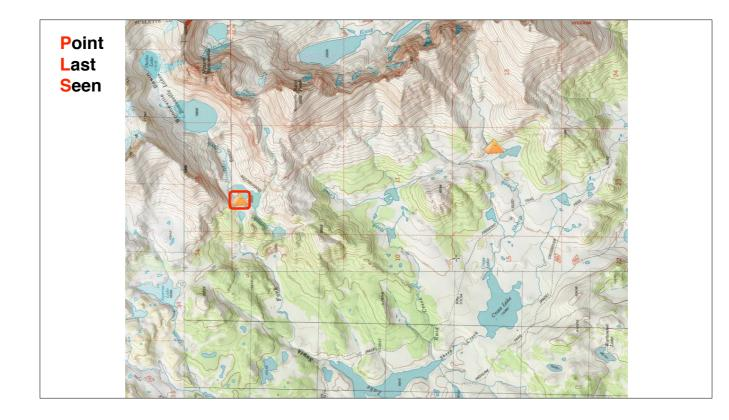
-Containment/Attraction

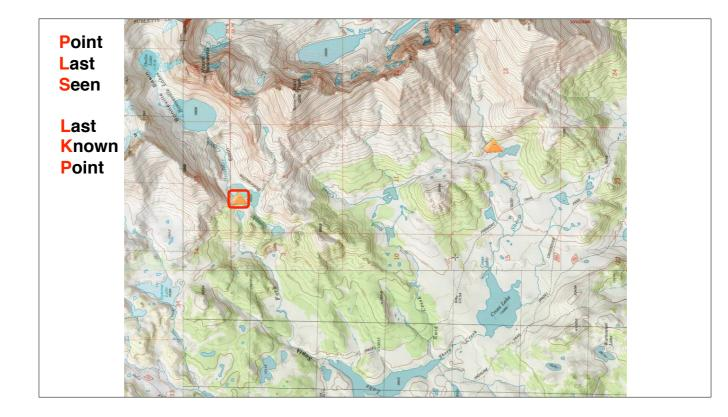
-Segmentation

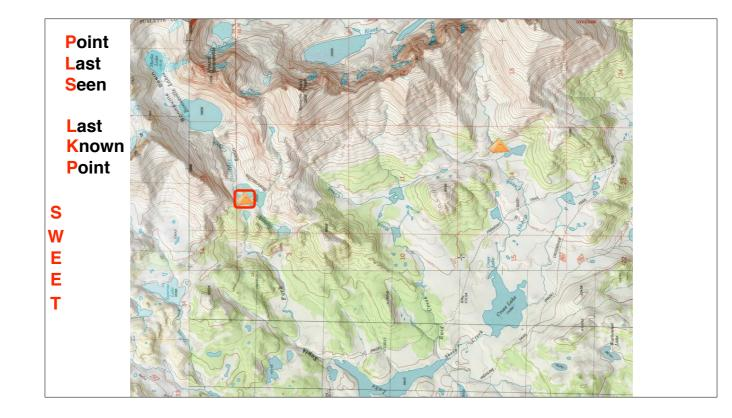
-POA - "attractiveness of any segment"

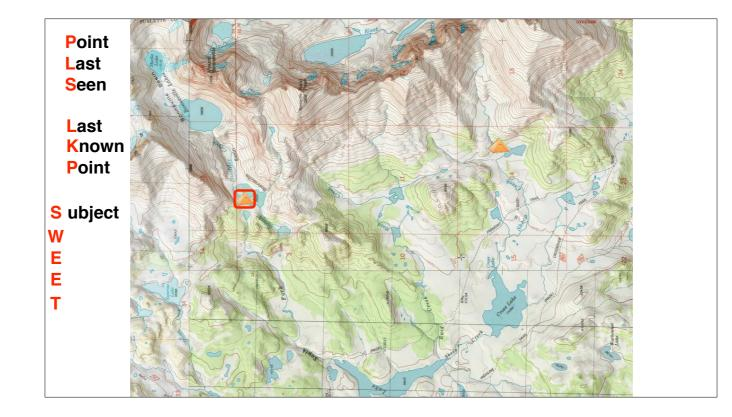
-POD - "if 100 bodies here, how many would have been found?"

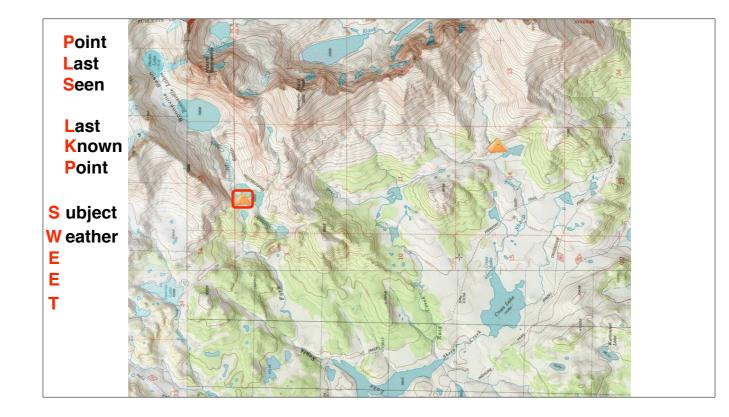


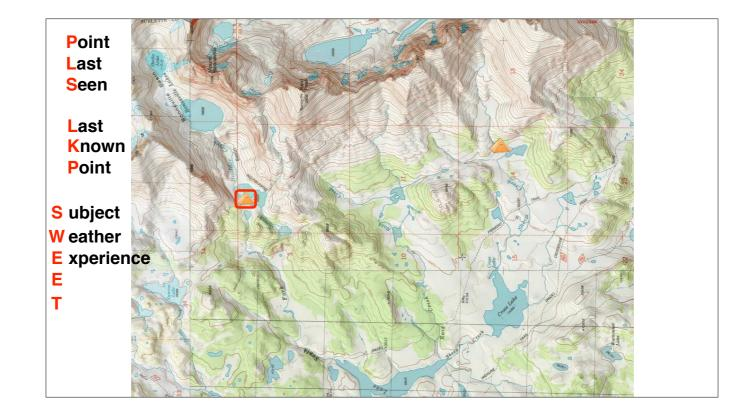


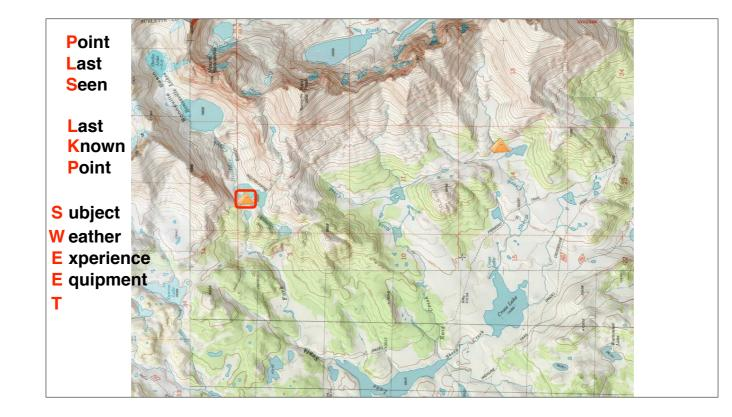


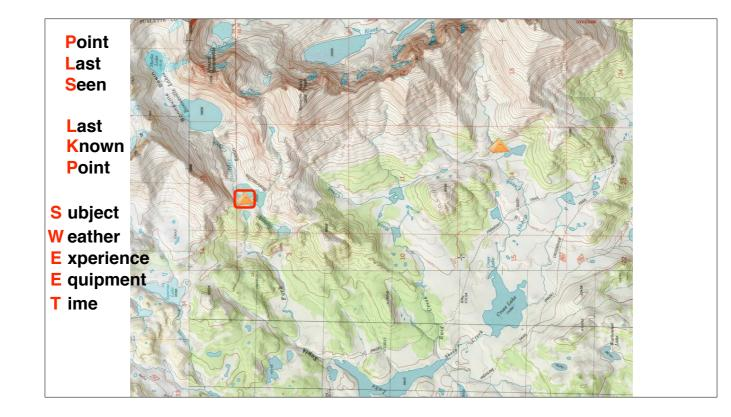


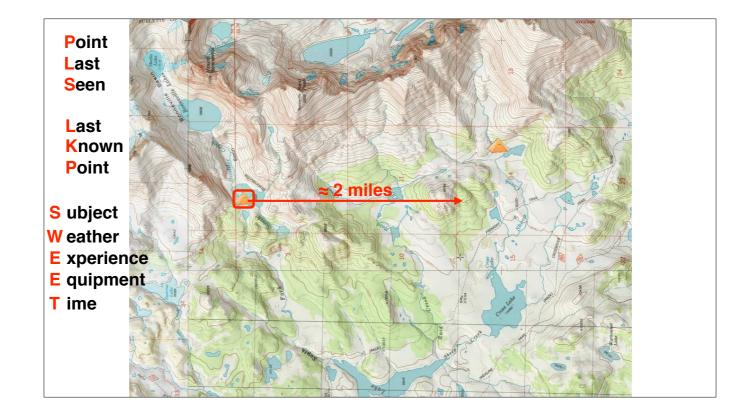


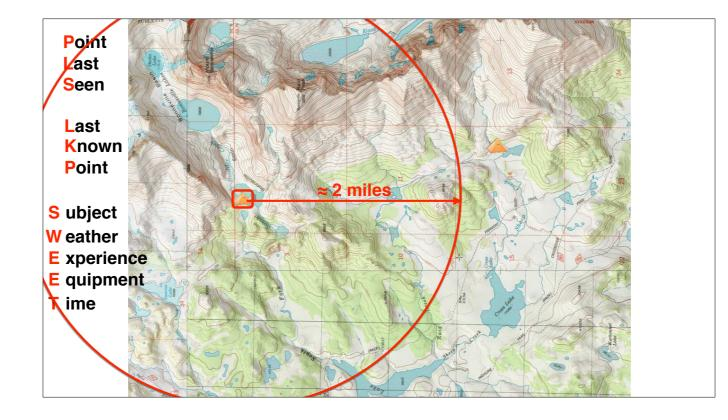


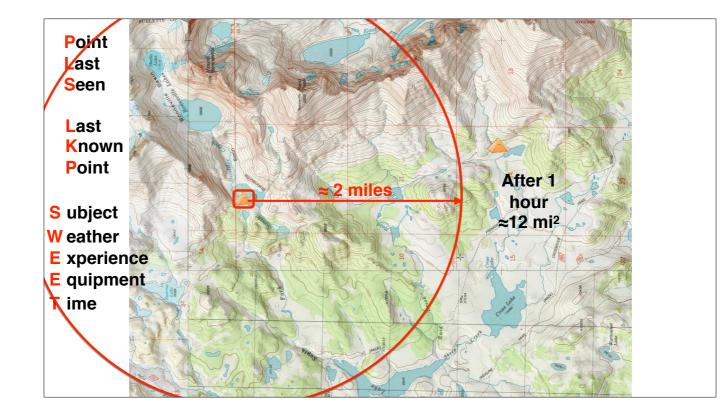


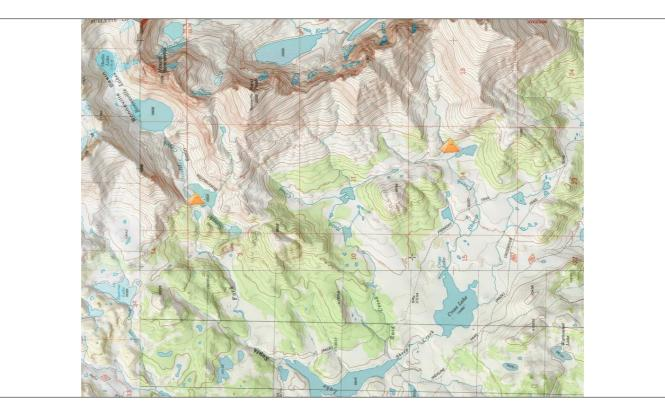












SEARCH

-Investigation: PLS/LKP

-SWEET

-Hasty Search/Communication

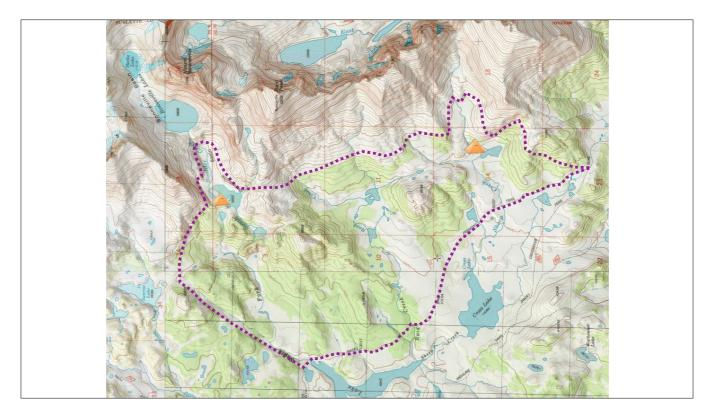
-Containment/Attraction

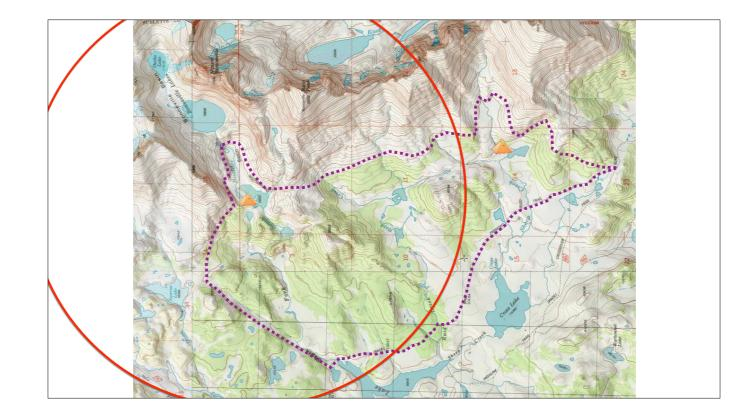
-Segmentation

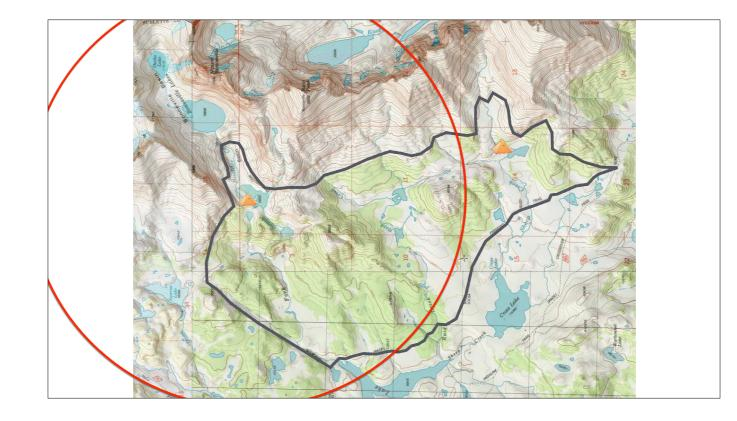
-POA

-POD

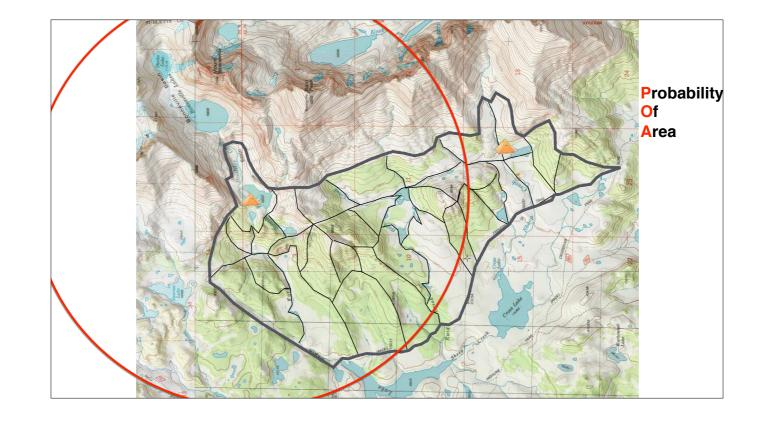
INSET PICTURE - is of segment area just left of pic, looking up toward Bonneville & Raid peaks

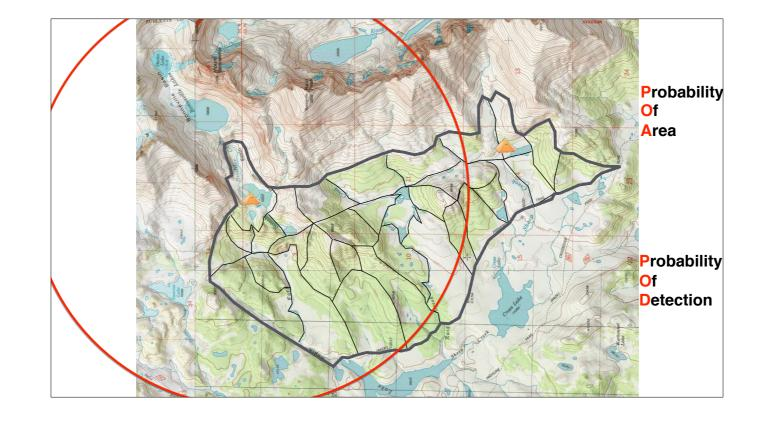


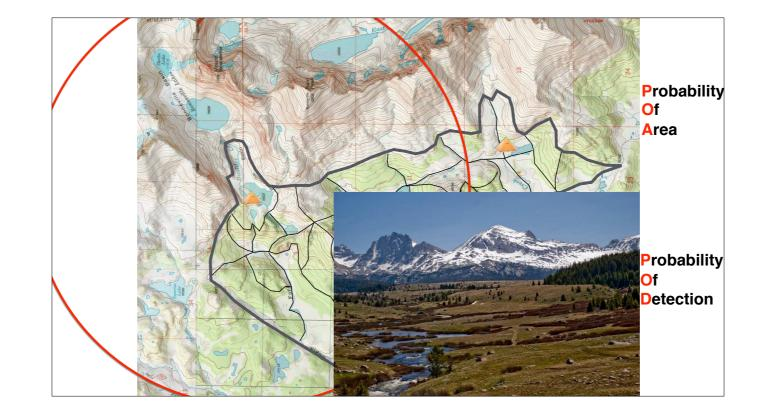





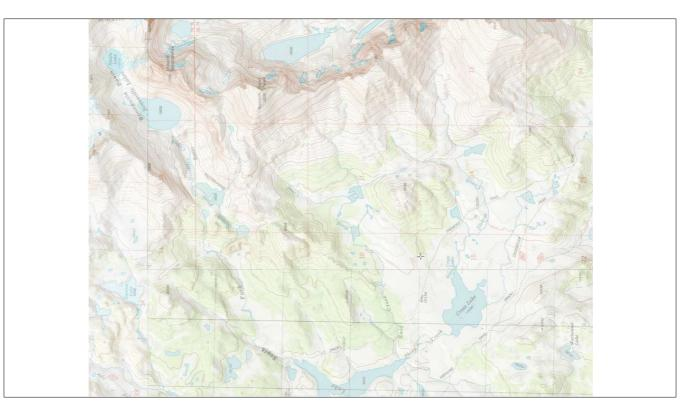












Self-Eval / SAR

considerations for decision Prevention

> Emergency Response Plan Delayed Person Plan/Lost Person Plan

•••

First Aid Kit

Primary, Alternate, Contingency, Emergency (levels of planning)

